# Planned Upgrade to Ardersier Waste Water System



### **Community Engagement**

#### **Information Events**

- 2pm to 6pm on Tuesday 28 June
- 2pm to 6pm on Wednesday 29 June
- 2pm to 6pm on Thursday 30 June
- 2pm to 6pm Monday 11 July
- 6pm to 9pm on Tuesday 12 July

www.scottishwater.co.uk/ardersier

#### Weekly drop in events and dedicated point of contact

Engagement with community council, councillors, MSPs and MP



### **Information Events**

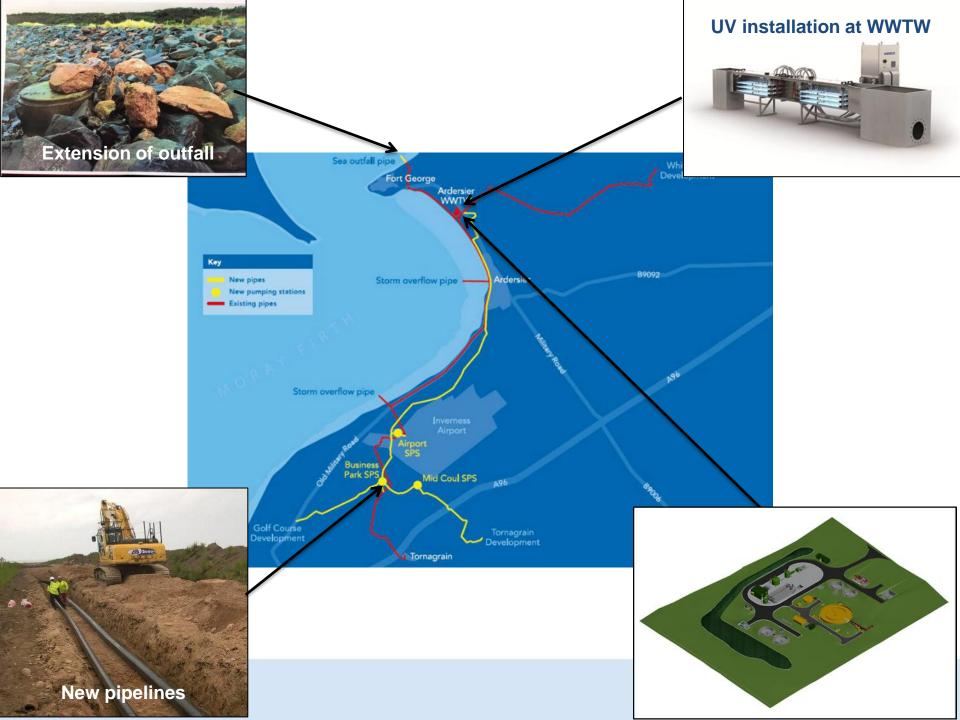
#### We are providing information on:

- The nature of the existing waste water systems
- Options that were considered for accommodating growth
- Our proposals for upgrading the waste water treatment facilities
- Our work with Moray estates to build a new pipeline

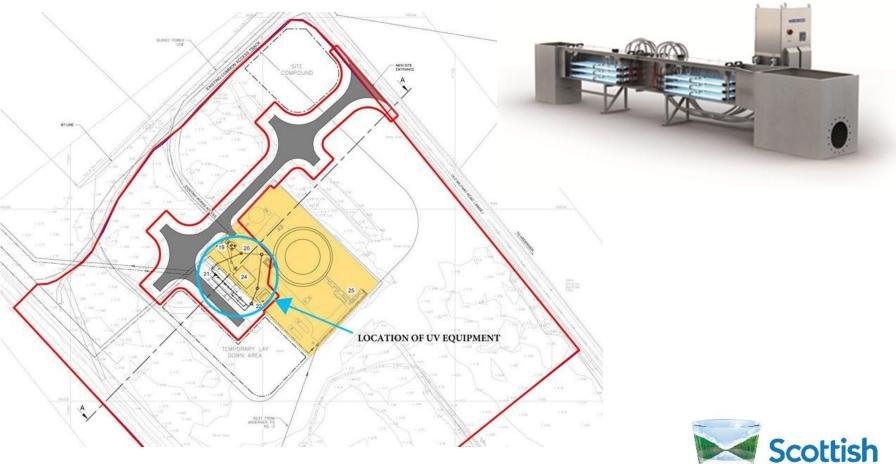
#### We want to hear your views on:

- How we manage the extra traffic during the projects
- How we minimise the impact on the community during the work
- How we minimise the impact on the environment during the work
- How we make sure we leave all areas we are working in the same, or better, condition than before we started





Ultraviolet light is a disinfection process that will enhance the environment and help protect dolphins in the Moray Firth





Starts - September 2016 and be completed by March 2017.

## Extension of the sea outfall pipe

FORT GEORGE

Outfall Work Area

Firing Range Office Sign in Point

Green indicates access route.

Highland Military Tattoo

Fort George 🔯

Office and Store Location

Access Route

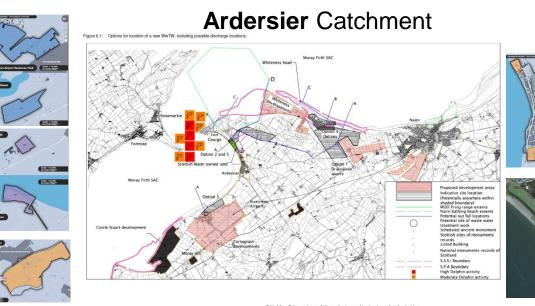








Allanfearn Inverness & North Kessock Catchment



#### 6.2.2 Sites for a new WwTW

A short list of potential sites for a new WwTW was drawn up from an assessment of the local region and land-use.

Consultation was undertaken with key stakeholders (SEPA, SNH and The Highland Council Planning and Archaeology units) to determine what the main constraining issues would be for each site and the short list of options was refined accordingly.

The shortlisted sites for further discussion were as follows:

- Option 1: Blackcastle / Drumdivan Quarry
- Option 2: Existing Ardersier WwTW or immediate vicinity
- Option 3: Inverness Airport Industrial Estate or Fisherton Area
- Option 4: Delnies Area west of Nairn and north of the B9092 road
- Option 5: Existing Ardersier WwTW or immediate vicinity with outfall locations for options 1 and 4

An overall layout drawing capturing all options is presented in Figure 6.1. Possible outfall locations were identified for each option.

Table 6.3: Option scoring results for meeting inc	reased treatm	nent capaci	ity in the s	short term								
Success Criterion		Options										
	Weightin g	1		2		3		4		5		
		Blackcastle or Drumdivan Quarry		Existing Ardersier WWTW or Immediate vicinity		Inverness Airport Industrial Estate		Defnies Area		Existing Ardersier WwTW/vicinity with outfalls as per options 1 & 4		
		Rating	Score	Rating	Score	Rating	Score	Rating	Score	Rating	Score	
Ease of acquiring planning consent												
including environmental impact	5	4	20	4	20	4	20	4	20	3	15	
Cost of Project	3.5	3	10.5	4	14	3	10.5	3	10.5	3	10.5	
Ease of land acquisition	4.5	3	13.5	5	22.5	- 4	18	3	13.5	4	18	
Community /Stakeholder acceptance	4	4	16	2	8	3	12	4	16	2	8	
Licenses Granted (Dolphin issues) - SEPA/FEPA	5	3	15	3	15	3	15	3	15	3	15	
Ability to meet short term needs	4	2	8	3	12	2	8	2	8	2	8	
Total Score		8:	3	91.5		83.5		83		74.5		
Preferred Option	Existing Ardersier WwTW or Immediate vicinity											

able 6.4: Option scoring results for meeting increased treatment capacity in the longer term

		Options										
Success Criterion	Weighting	1		2		3		4		5		
		Blackcastle or Drumdivan Quarry		Existing Ardersier WwTW or Immediate vicinity		Inverness Airport Industrial Estate		Delnies Area		Existing Ardersier WWTW or immediate vicinity with outfalls as per options 1 & 4		
		Rating	Score	Rating	Score	Rating	Score	Rating	Score	Rating	Score	
Ease of acquiring planning consent including environmental impact	5	4	20	4	20	3	15	4	20	4	20	
Cost of Project	3.5	4	14	5	17.5	4	14	4	14	4	14	
Ease of land acquisition	4.5	4	18	5	22.5	4	18	4	18	5	22.5	
Community /Stakeholder acceptance	4	3	12	3	12	2	8	4	16	3	12	
Licenses Granted (Dolphin issues) - SEPA/FEPA	5	3	15	3	15	3	15	3	15	3	15	
Ability to meet long term needs	- 4	4	16	3	12	3	12	4	16	3	12	
Total Score		95		99		82		99		95.5		
Preferred Option	Existing Arderster WwTW or Immediate vicinity / Delnies Area											


Planning El/ Assessment

#### Nairn Catchment

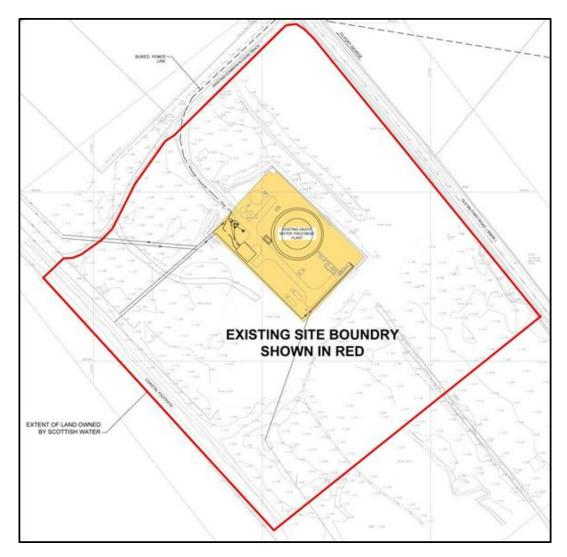




#### Supporting Development Scottish











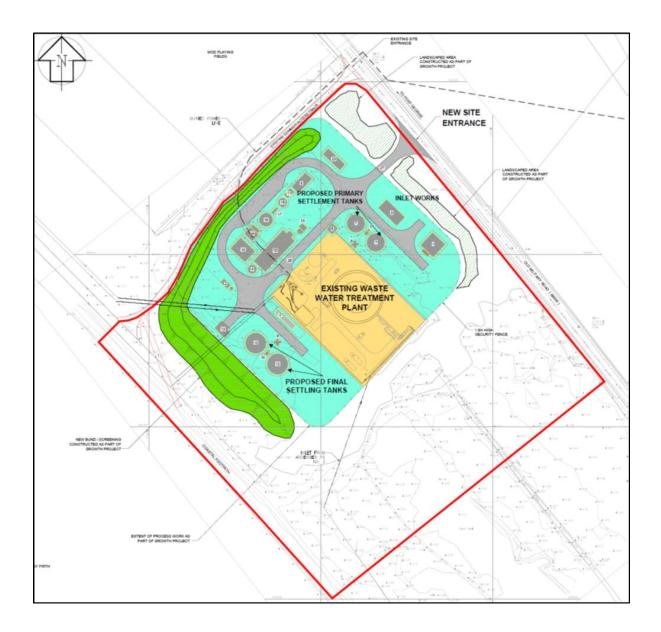






















### **Information Events**

#### We are providing information on:

- The nature of the existing waste water systems
- Options that were considered for accommodating growth
- Our proposals for upgrading the waste water treatment facilities
- Our work with Moray estates to build a new pipeline

#### We want to hear your views on:

- How we manage the extra traffic during the projects
- How we minimise the impact on the community during the work
- How we minimise the impact on the environment during the work
- How we make sure we leave all areas we are working in the same, or better, condition than before we started



### What happens next?

- We will consider all the feedback received
- We will write to you to provide further updates
- We will keep our website updated: <u>www.scottishwater.co.uk/ardersier</u>
- Dedicated point of contact and weekly drop in events
- We will discuss the work with community council, councillors, MSPs and MP
- We will hold further information events and are happy to attend future community council meetings and meet stakeholders



# Questions

